

NORTH PARK | MID-CITY BIKEWAYS

UNIVERSITY BIKEWAY

MARCH 1, 2018





- I. Project Overview
- II. Project Features
- III. Project Schedule & Next Steps

SANDAG Project Manager

Alison Moss
University Bikeway
(619) 595-5354
alison.moss@sandag.org



NORTH PARK | MID-CITY BIKEWAYS









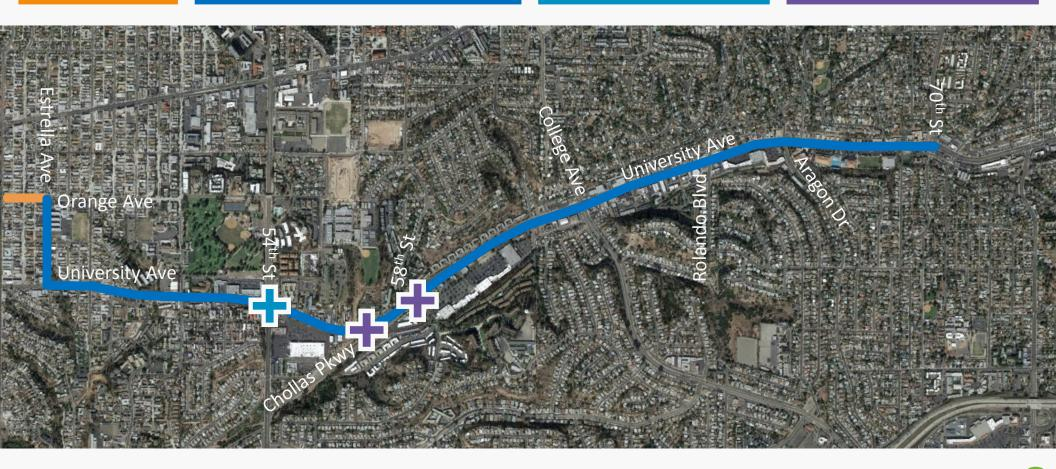
PROPOSED IMPROVEMENTS

Bike Boulevard

Buffered & Protected Bike Lanes

Protected Intersection

Reconfigure Intersection









PROPOSED IMPROVEMENTS:

Parking Protected Bike Lanes



PARK

Fark away from the curb, outside the bikeway and to the left of the buffer zone.

LOAD

Use the buffer zone to access your car. Watch for passing bikes.

BIKE

Ride in the new protected bikeway. Watch for crossing pedestrians.

WALK

Use the pedestrian path to get to your destination or to the crosswalk.





PROPOSED IMPROVEMENTS:

Parking Protected Bike Lanes








PROPOSED IMPROVEMENTS

Protected Intersection





PROPOSED IMPROVEMENTS

Protected Intersection





POSSIBLE PROPOSED IMPROVEMENTS: BUS ISLANDS





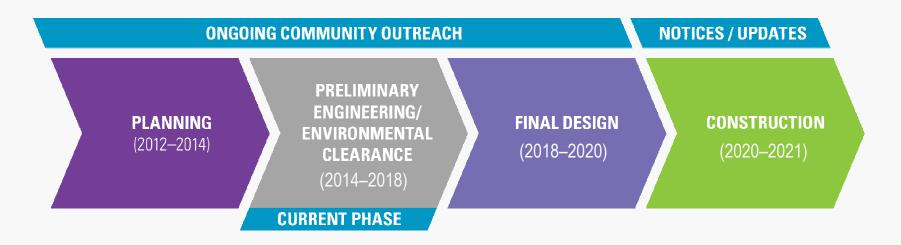


POSSIBLE PROPOSED IMPROVEMENTS: BUS ISLANDS





PROJECT SCHEDULE



NEXT STEPS

- Open House / Public Hearing Late Spring or Early Summer 2018
- Please sign up for email updates







QUESTIONS?

Alison Moss
Project Manager
San Diego Association of Governments
(619) 595-5354 / Alison.Moss@sandag.org

KeepSanDiegoMoving.com/UniversityBikeway

